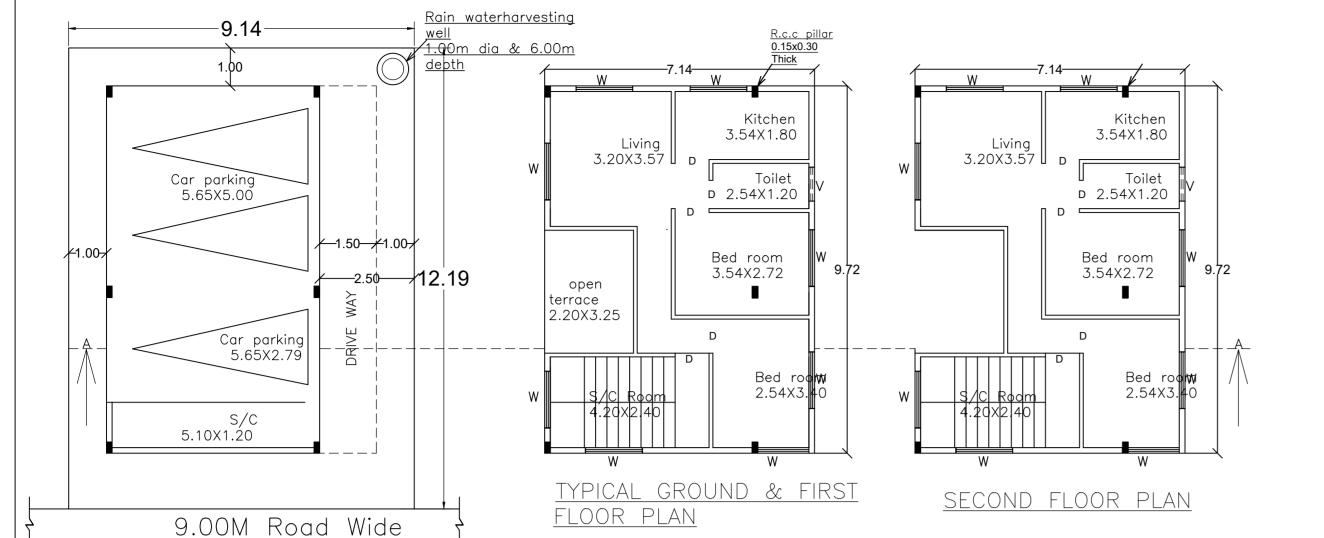
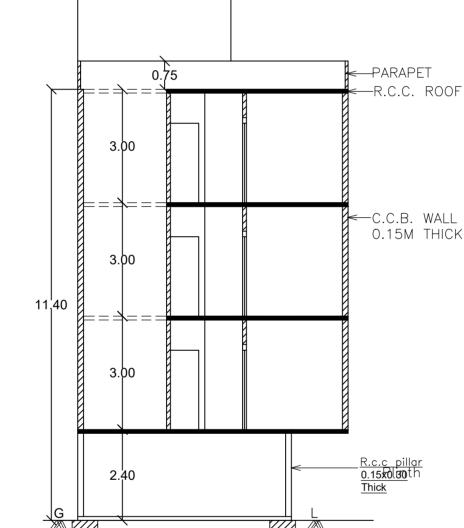
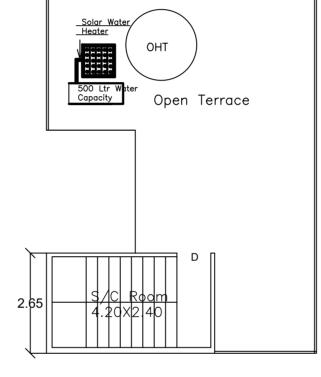


251.89

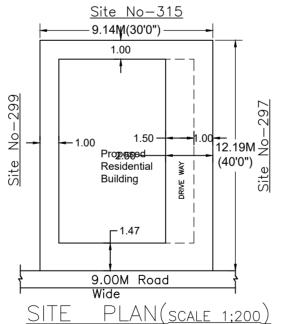


STILT FLOOR PLAN





TERRACE FLOOR PLAN



## Block USE/SUBUSE Details

Block : RESI (1)

251.89

FRONT ELEVATION

Block Name	Block Use	Block SubUse	Block Structure	Block Land Use Category
RESI (1)	Residential	Plotted Resi development	Bldg upto 11.5 mt. Ht.	R

UnitBUA Table for Block :RESI (1)

-							
	FLOOR	Name	UnitBUA Type	UnitBUA Area	Carpet Area	No. of Rooms	No. of Tenement
	TYPICAL - GROUND& FIRST FLOOR PLAN	SPLIT 1	FLAT	61.76	44.57	5	2
	SECOND FLOOR PLAN	SPLIT 3	FLAT	61.76	44.57	5	1
	Total:	-	-	185.29	133.70	15	3

Floor Name	Total Built Up	Deductions (A	rea in Sq.mt.)	Proposed FAR Area (Sq.mt.)	Total FAR Area	Tnmt (No.)	
	Area (Sq.mt.)	StairCase	Parking	Resi.	(Sq.mt.)		
Terrace Floor	11.79	11.79	0.00	0.00	0.00	00	
Second Floor	61.76	0.00	0.00	61.76	61.76	01	
First Floor	61.76	0.00	0.00	61.76	61.76	01	
Ground Floor	61.76	0.00	0.00	61.76	61.76	01	
Stilt Floor	54.82	0.00	48.70	0.00	6.12	00	
Total:	251.89	11.79	48.70	185.28	191.40	03	
Total Number of Same Blocks	1						

48.70

185.28

191.40

11.79

Block	No. of Same Bldg	Total Built Up Area (Sq.mt.)	Deductions (Area in Sq.mt.)		Proposed FAR Area (Sq.mt.)	Total FAR Area (Sq.mt.)	Tnmt (No.)	
			StairCase	Parking	Resi.			
RESI (1)	1	251.89	11.79	48.70	185.28	191.40	03	
Grand Total:	1	251.89	11.79	48.70	185.28	191.40	3.00	

Required Parking(Table 7a)

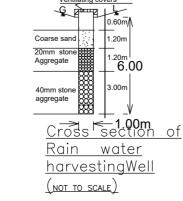
FAR &Tenement Details

, AS PER SOIL

Block	Туре	Cubling	Area	Ur	its		Car			
Name	туре	SubUse	Subose	Subuse (So	(Sq.mt.)	Reqd.	Prop.	Reqd./Unit	Reqd.	Prop.
RESI (1)	Residential	Plotted Resi development	50 - 225	1	-	1	3	-		
	Total :		-	-	-	-	3	3		

Parking Check (Table 7b)

Vehicle Type	Re	qd.	Achieved		
verlicie Type	No. Area (Sq.mt.)		No.	Area (Sq.mt.)	
Car	3	41.25	3	41.25	
Total Car	3	41.25	3	41.25	
TwoWheeler	-	13.75	0	0.00	
Other Parking	-	-	-	7.45	
Total		55.00	48.70		



Approval Condition :

This Plan Sanction is issued subject to the following conditions:

1. Sanction is accorded for the Residential Building at 298, 'D' GROUP EMLOYEES LAYOUT SRIGANDHADAKAVALU VILLAGE, Bangalore.

a).Consist of 1Stilt + 1Ground + 2 only.2.Sanction is accorded for Residential use only. The use of the building shall not be deviated to any other use.

3.48.70 area reserved for car parking shall not be converted for any other purpose.

4.Development charges towards increasing the capacity of water supply, sanitary and power main has to be paid to BWSSB and BESCOM if any.5.Necessary ducts for running telephone cables, cubicles at ground level for postal services & space

for dumping garbage within the premises shall be provided.

6. The applicant shall INSURE all workmen involved in the construction work against any accident during the time of construction.

/ untoward incidents arising during the time of construction.

7.The applicant shall not stock any building materials / debris on footpath or on roads or on drains.

The debris shall be removed and transported to near by dumping yard.

8. The applicant shall maintain during construction such barricading as considered necessary to prevent dust, debris & other materials endangering the safety of people / structures etc. in & around the site.

9. The applicant shall plant at least two trees in the premises.

10.Permission shall be obtained from forest department for cutting trees before the commencement of the work.

11.License and approved plans shall be posted in a conspicuous place of the licensed premises. The building license and the copies of sanctioned plans with specifications shall be mounted on a frame and displayed and they shall be made available during inspections.

12.If any owner / builder contravenes the provisions of Building Bye-laws and rules in force, the Architect / Engineer / Supervisor will be informed by the Authority in the first instance, warned in the second instance and cancel the registration if the same is repeated for the third time.

13. Technical personnel, applicant or owner as the case may be shall strictly adhere to the duties and responsibilities specified in Schedule - IV (Bye-law No. 3.6) under sub section IV-8 (e) to (k). 14. The building shall be constructed under the supervision of a registered structural engineer.

15.On completion of foundation or footings before erection of walls on the foundation and in the case of columnar structure before erecting the columns "COMMENCEMENT CERTIFICATE" shall be obtained.
 16.Drinking water supplied by BWSSB should not be used for the construction activity of the building.
 17.The applicant shall ensure that the Rain Water Harvesting Structures are provided & maintained in

good repair for storage of water for non potable purposes or recharge of ground water at all times having a minimum total capacity mentioned in the Bye-law 32(a).

18.If any owner / builder contravenes the provisions of Building Bye-laws and rules in force, the

authority will inform the same to the concerned registered Architect / Engineers / Supervisor in the first instance, warn in the second instance and cancel the registration of the professional if the same is repeated for the third time.

19. The Builder / Contractor / Professional responsible for supervision of work shall not shall not materially and structurally deviate the construction from the sanctioned plan, without previous approval of the authority. They shall explain to the owner s about the risk involved in contravention of the provisions of the Act, Rules, Bye-laws, Zoning Regulations, Standing Orders and Policy Orders of the BBMP.

20.In case of any false information, misrepresentation of facts, or pending court cases, the plan sanction is deemed cancelled.
Special Condition as per Labour Department of Government of Karnataka vide ADDENDUM

Special Condition as per Labour Department of Government of Karnataka vide ADDENDUM (HosadaagiHoodike) Letter No. LD/95/LET/2013, dated: 01-04-2013 :

1.Registration of

Applicant / Builder / Owner / Contractor and the construction workers working in the construction site with the "Karnataka Building and Other Construction workers Welfare Board"should be strictly adhered to

2.The Applicant / Builder / Owner / Contractor should submit the Registration of establishment and list of construction workers engaged at the time of issue of Commencement Certificate. A copy of the same shall also be submitted to the concerned local Engineer in order to inspect the establishment and ensure the registration of establishment and workers working at construction site or work place.

3.The Applicant / Builder / Owner / Contractor shall also inform the changes if any of the list of

workers engaged by him.

4.At any point of time No Applicant / Builder / Owner / Contractor shall engage a construction worker in his site or work place who is not registered with the "Karnataka Building and Other Construction workers Welfare Board".

Note:

1.Accommodation shall be provided for setting up of schools for imparting education to the children of construction workers in the labour camps / construction sites.

2.List of children of workers shall be furnished by the builder / contractor to the Labour Department which is mandatory.

3.Employment of child labour in the construction activities strictly prohibited.

vide lp number: BBMP/Ad.Com./RJH/0121/19-20

Validity of this approval is two years from the date of issue.

4.Obtaining NOC from the Labour Department before commencing the construction work is a must.5.BBMP will not be responsible for any dispute that may arise in respect of property in question.6.In case if the documents submitted in respect of property in question is found to be false or

fabricated, the plan sanctioned stands cancelled automatically and legal action will be initiated.

The plans are approved in accordance with the acceptance for approval by the Assistant Director of town planning (RR NAGAR) on date:18/05/2019

to terms and conditions laid down along with this building plan approval.

BHRUHAT BENGALURU MAHANAGARA PALIKE

## PLOT BOUNDARY ABUTTING ROAD PROPOSED WORK (COVERAGE AREA)

**COLOR INDEX** 

EXISTING (To be retained)
EXISTING (To be demolished)

VERSION NO.: 1.0.9 AREA STATEMENT (BBMP) VERSION DATE: 01/11/2018 PROJECT DETAIL: Authority: BBMP Plot Use: Residential Inward\_No: Plot SubUse: Plotted Resi development BBMP/Ad.Com./RJH/0121/19-20 Application Type: Suvarna Parvangi Land Use Zone: Residential (Main) Plot/Sub Plot No.: 298 Proposal Type: Building Permission Khata No. (As per Khata Extract): 298/298 Nature of Sanction: New Locality / Street of the property: 'D' GROUP EMLOYEES LAYOUT Location: Ring-III SRIGANDHADAKAVALU VILLAGE AREA DETAILS: SQ.MT. AREA OF PLOT (Minimum) 111.42 NET AREA OF PLOT (A-Deductions) 111.42 COVERAGE CHECK Permissible Coverage area (75.00 %) 83.56 Proposed Coverage Area (49.2 %) 54.82 Achieved Net coverage area (49.2 %) 54.82 Balance coverage area left (25.8 %) 28.74 Permissible F.A.R. as per zoning regulation 2015 (1.75) 194.98 Additional F.A.R within Ring I and II (for amalgamated plot -) 0.00 Allowable TDR Area (60% of Perm FAR ) 0.00 Allowable max. F.A.R Plot within 150 Mt radius of Metro station ( - ) 0.00 Total Perm. FAR area (1.75) 194.98 Residential FAR (96.80%) 185.29 Proposed FAR Area 191.41 Achieved Net FAR Area (1.72) 191.41 Balance FAR Area (0.03) 3.57 **BUILT UP AREA CHECK** Proposed BuiltUp Area 251.89

Approval Date: 05/18/2019 1:26:25 PM

Achieved BuiltUp Area

## Payment Details

Sr No.	Challan Number	Receipt Number	Amount (INR)	Payment Mode	Transaction Number	Payment Date	Remark
1	BBMP/1257/CH/19-20	BBMP/1257/CH/19-20	1544.9	Online	8387128693	05/01/2019 11:20:02 PM	
	No.		Amount (INR)	Remark			
·	1	S	1544.9	-			

OWNER / GPA HOLDER'S SIGNATURE

OWNER'S ADDRESS WITH ID NUMBER & CONTACT NUMBER: SANDEEP. V. NO-74, 12TH MAIN, 9TH BLOCK, 2ND STAGE, NAGARABHAVI

ARCHITECT/ENGINEER
/SUPERVISOR 'S SIGNATURE

CHANDRASHEKAR P.K #231/D, 1st F 9th B MAIN ROAD, FREEDOM FIGHT LAYOUT, LAGGERE, BANGALORE-5

E-3721/2012-13

St F SH1 E-E

PROJECT TITLE :

PROPOSED RESIDENTIAL BUILDING AT SITE NO-298 D GROUP EMPLOYEES LAYOUT BANGALORE WARD NO-129

DRAWING TITLE :

492926655-16-05-2019 01-48-57\$\_\$V SANDEEP

SHEET NO: 1

ASSISTANT DIRECTOR OF TOWN PLANNING (RR NAGAR)